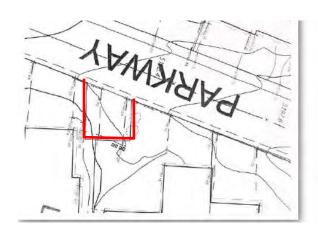
Claridge Pointe Homeowners Association Visitor Parking and Mailbox Parking

Plot plan prepared by Bigby and Associates and submitted September 10, 2003

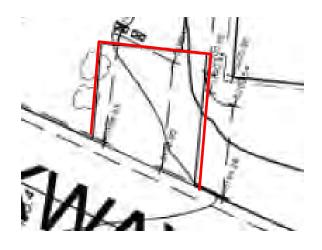


North Claridge Mail Box 5 Minute Parking and One Visitor Parking space





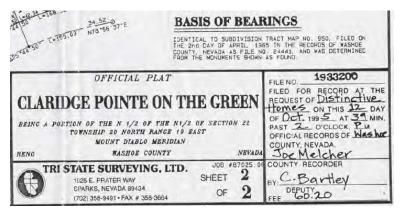
North Claridge One Visitor Parking space between 7740 and 7750 North Claridge Pointe Parkway





Claridge Pointe Homeowners Association Visitor Parking and Mailbox Parking

Original plan filed with the City of Reno October 12, 1995



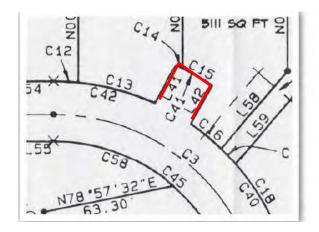
South Claridge Visitor Parking spaces between 7591 and 7601 Diamond Pointe Way





South Claridge Visitor Parking spaces between 7680 and 7690 South Claridge Pointe Parkway.

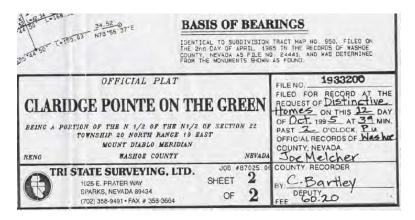
The builders improperly located parking in front of 7680 SCP. The Association owns the land as shown on plot plan and in picture.





Claridge Pointe Homeowners Association Visitor Parking and Mailbox Parking

Original plan filed with the City of Reno October 12, 1995



South Claridge Visitor Parking between 7540 and 7550 Diamond Pointe Way





South Claridge Pointe Parking, four Visitors slots and three 5 minute mailbox parking slots between 140 Platinum Pointe Way and 7660 Diamond Pointe Way.



