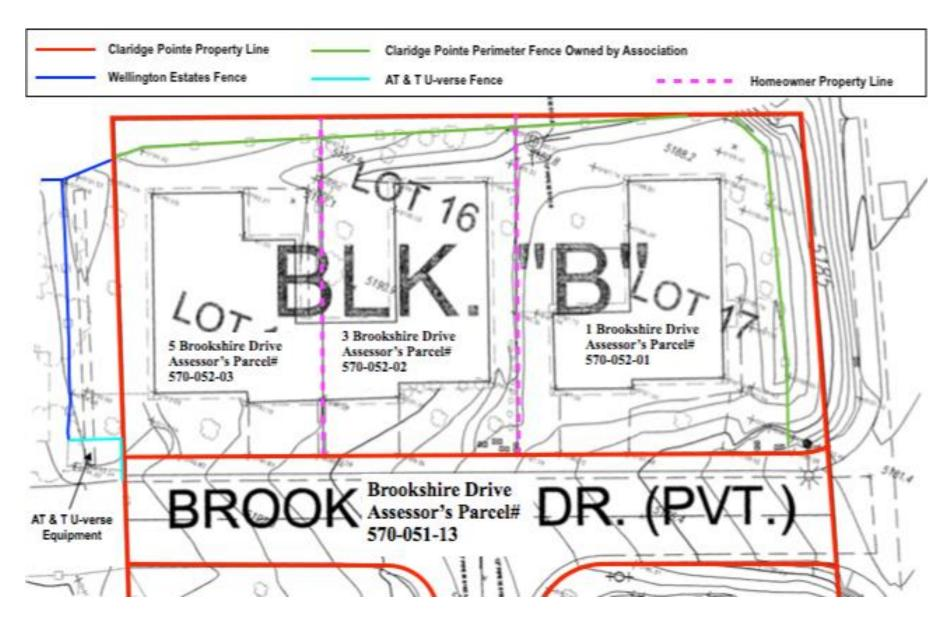
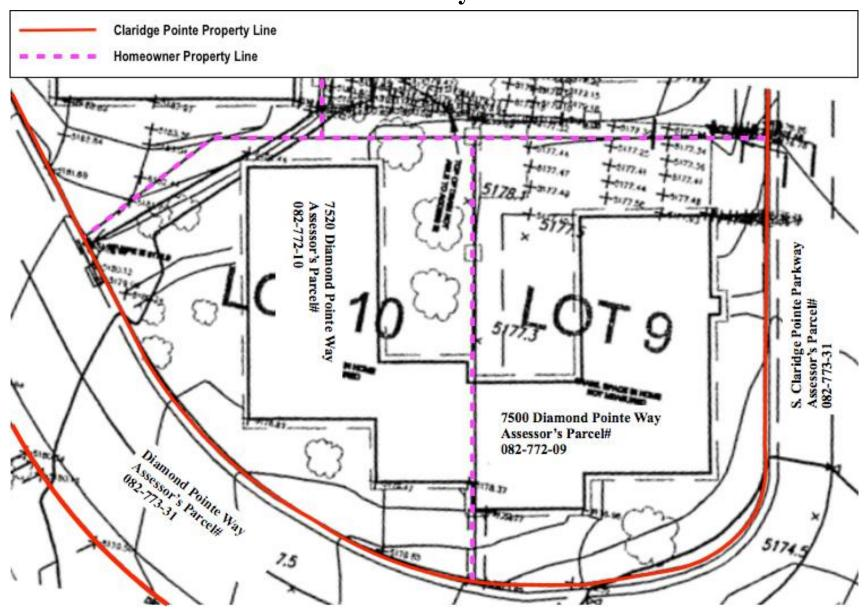
### Claridge Pointe Homeowners Association Part V – Topographic Maps and Plot Plans - Bigby and Associates 9/10/2003 Brookshire Drive 1, 3, and 5



#### Claridge Pointe Homeowners Association Part V – Topographic Maps and Plot Plans - Bigby and Associates 9/10/2003 Diamond Pointe Way 7500 and 7520



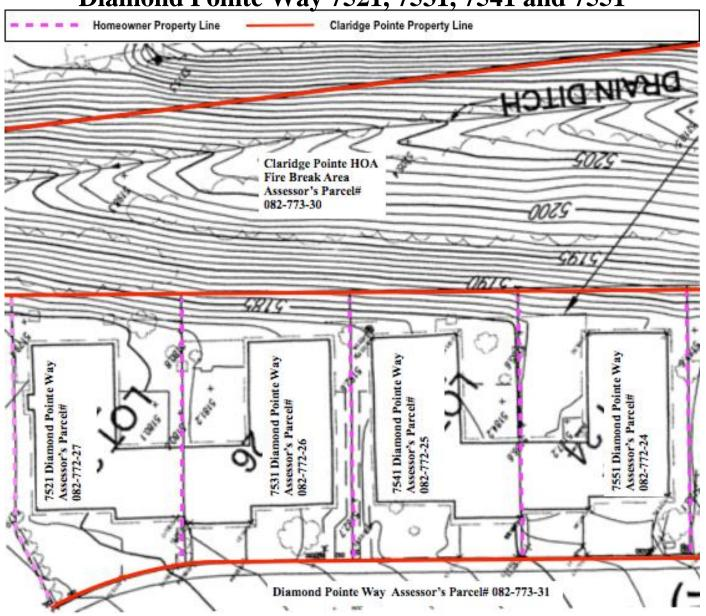
# Claridge Pointe Homeowners Association Part V – Topographic Maps and Plot Plans - Bigby and Associates 9/10/2003 Diamond Pointe Way 7501 and 7511



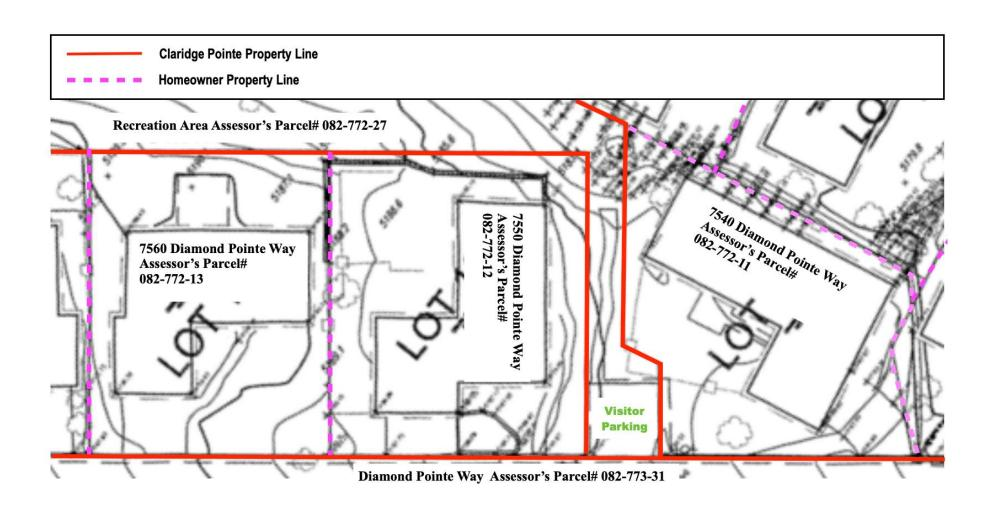
#### **Claridge Pointe Homeowners Association**

Part V – Topographic Maps and Plot Plans - Bigby and Associates 9/10/2003

**Diamond Pointe Way 7521, 7531, 7541 and 7551** 

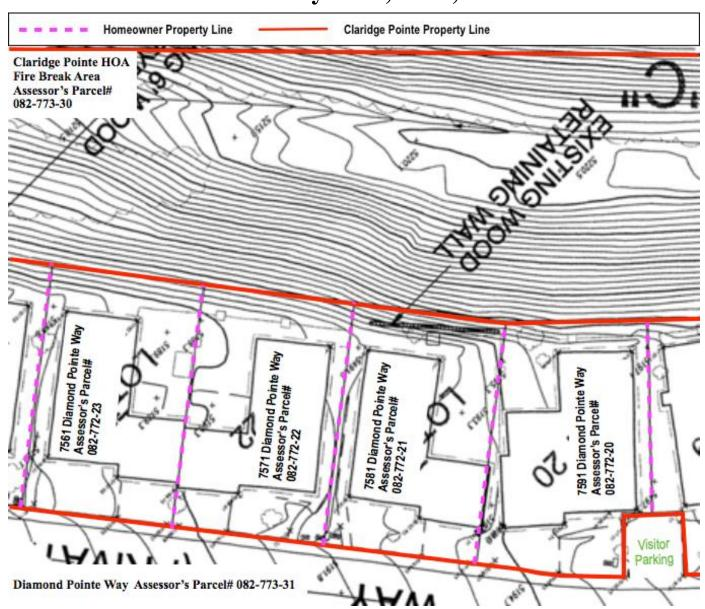


### Claridge Pointe Homeowners Association Part V – Topographic Maps and Plot Plans - Bigby and Associates 9/10/2003 Diamond Pointe Way 7540, 7550 and 7560

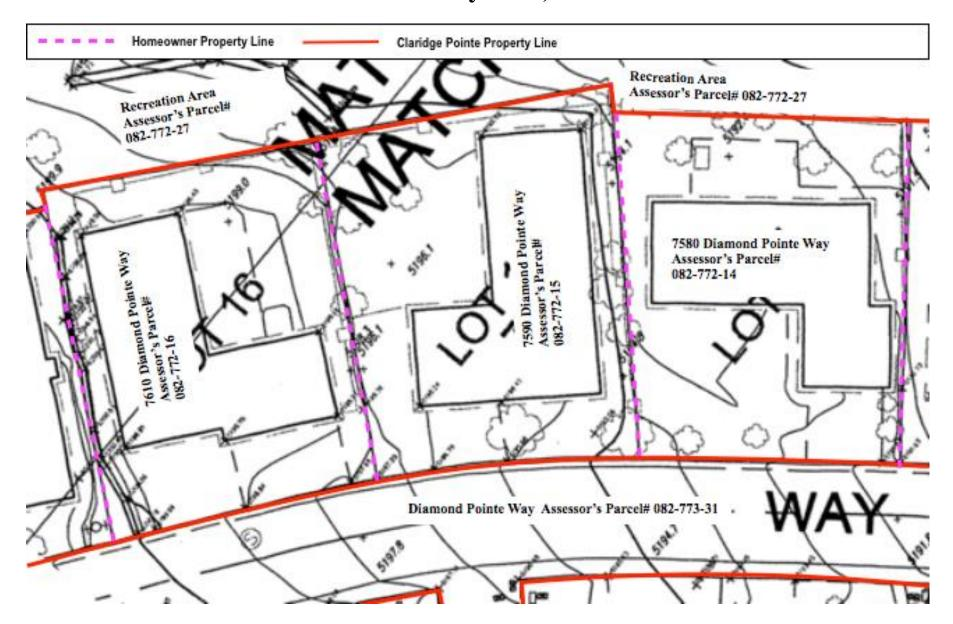


#### Claridge Pointe Homeowners Association

#### Part V – Topographic Maps and Plot Plans - Bigby and Associates 9/10/2003 Diamond Pointe Way 7561, 7571, 7581 and 7591

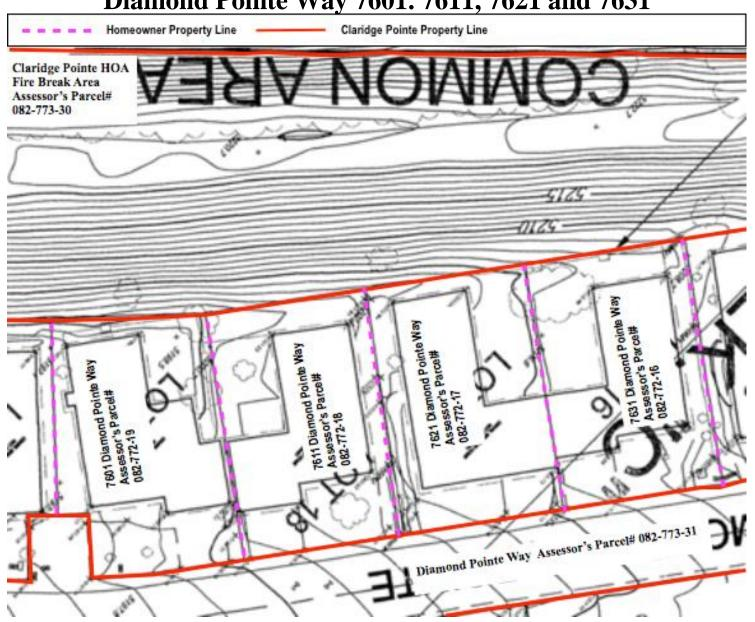


### Claridge Pointe Homeowners Association Part V – Topographic Maps and Plot Plans - Bigby and Associates 9/10/2003 Diamond Pointe Way 7580, 7590 and 7610

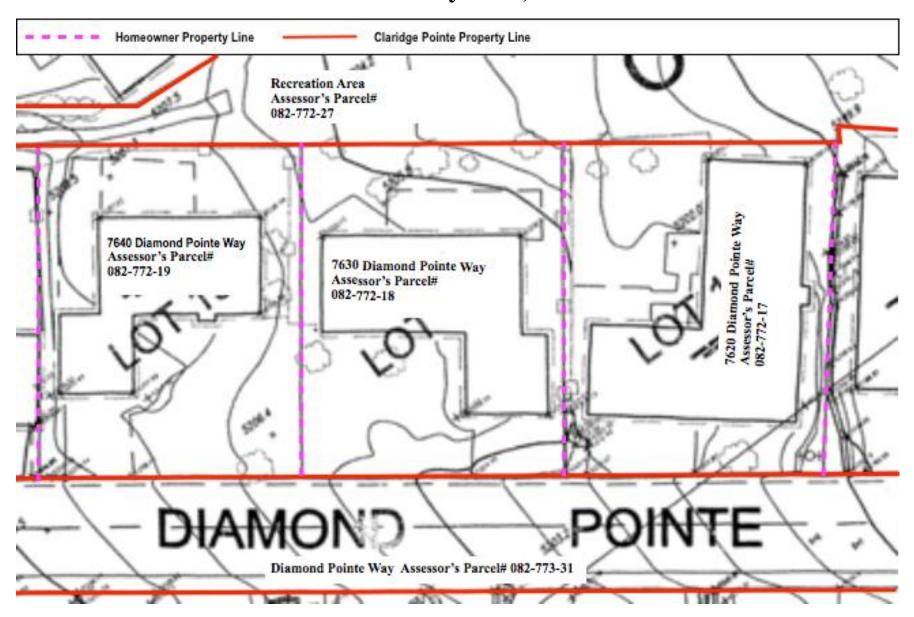


#### **Claridge Pointe Homeowners Association**

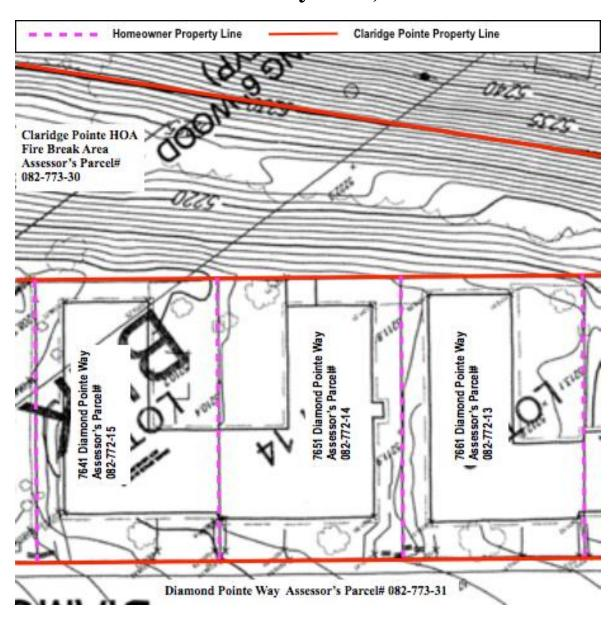
#### Part V – Topographic Maps and Plot Plans - Bigby and Associates 9/10/2003 Diamond Pointe Way 7601. 7611, 7621 and 7631



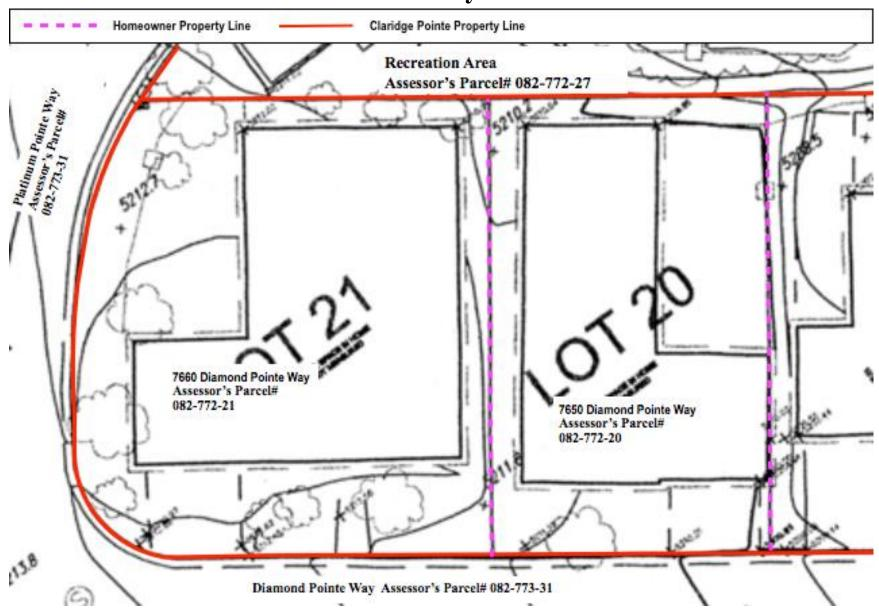
# Claridge Pointe Homeowners Association Part V – Topographic Maps and Plot Plans - Bigby and Associates 9/10/2003 Diamond Pointe Way 7620, 7630 and 7640



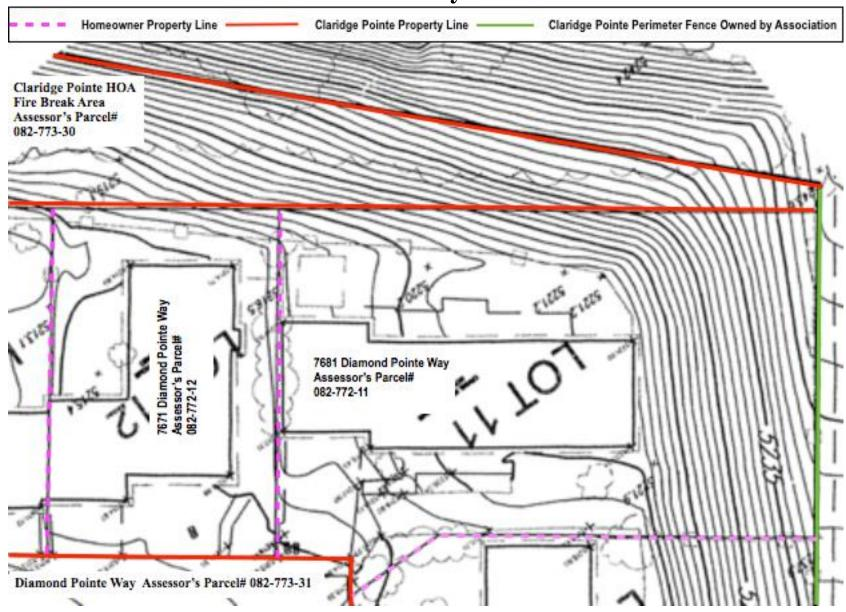
# Claridge Pointe Homeowners Association Part V – Topographic Maps and Plot Plans - Bigby and Associates 9/10/2003 Diamond Pointe Way 7641, 7651 and 7661



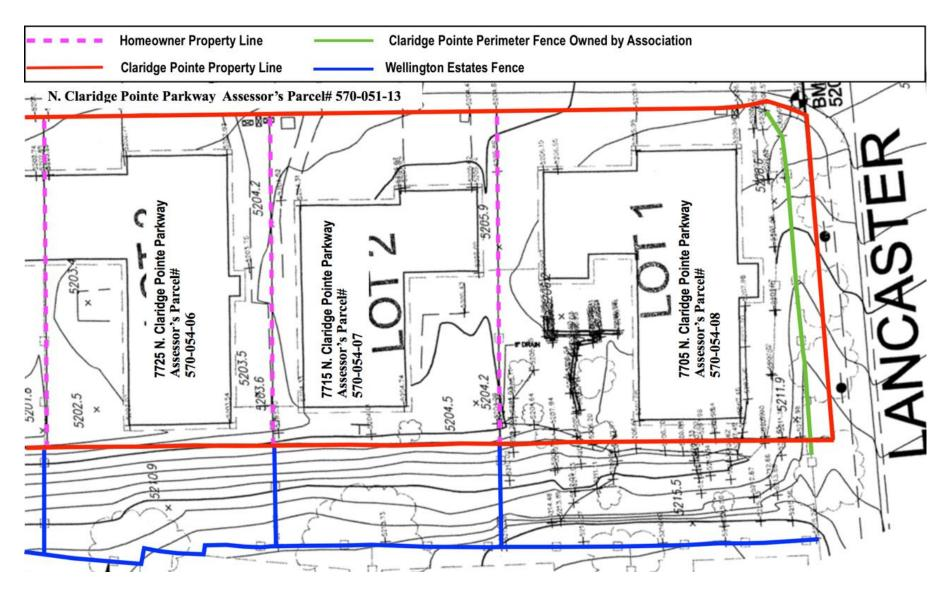
### Claridge Pointe Homeowners Association Part V – Topographic Maps and Plot Plans - Bigby and Associates 9/10/2003 Diamond Pointe Way 7650 and 7660



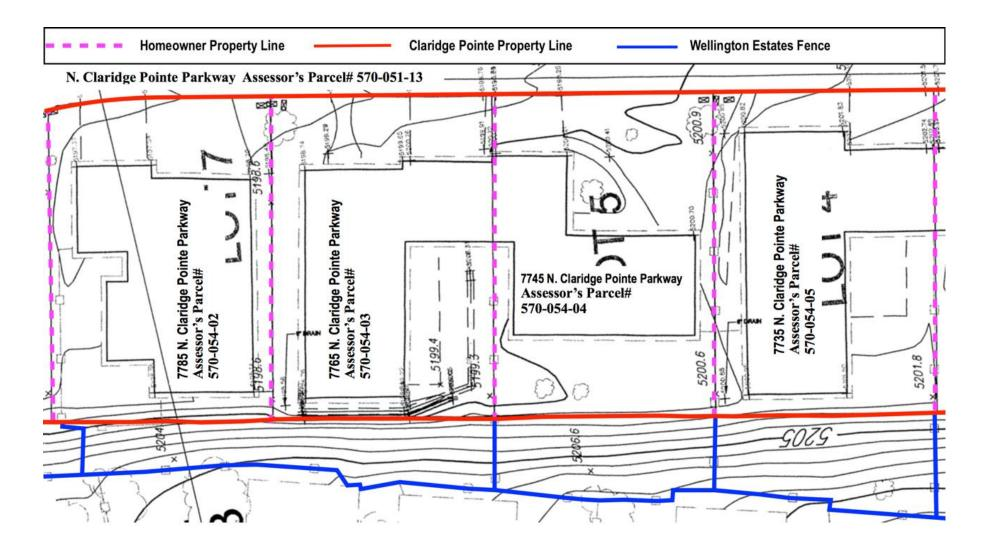
#### Claridge Pointe Homeowners Association Part V – Topographic Maps and Plot Plans - Bigby and Associates 9/10/2003 Diamond Pointe Way 7671 and 7681



# Claridge Pointe Homeowners Association Part V – Topographic Maps and Plot Plans - Bigby and Associates 9/10/2003 North Claridge Pointe Parkway 7705, 7715 and 7725

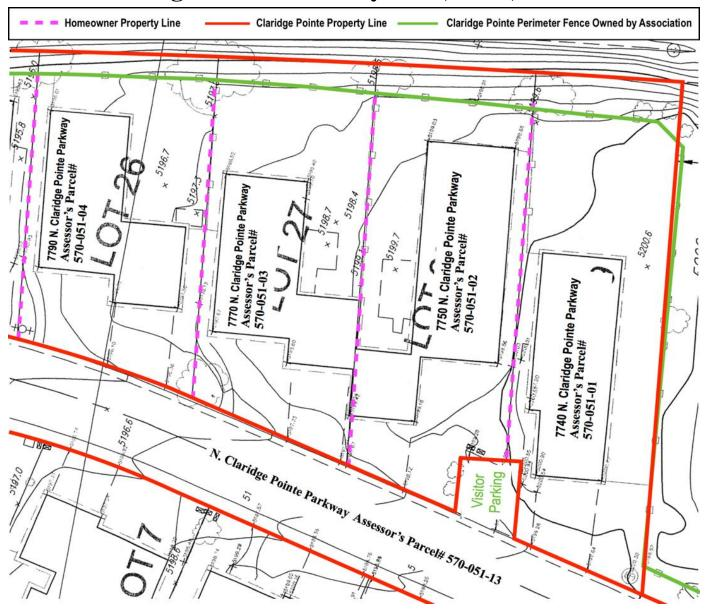


#### Claridge Pointe Homeowners Association Part V – Topographic Maps and Plot Plans - Bigby and Associates 9/10/2003 North Claridge Pointe Parkway 7735, 7745, 7765 and 7785

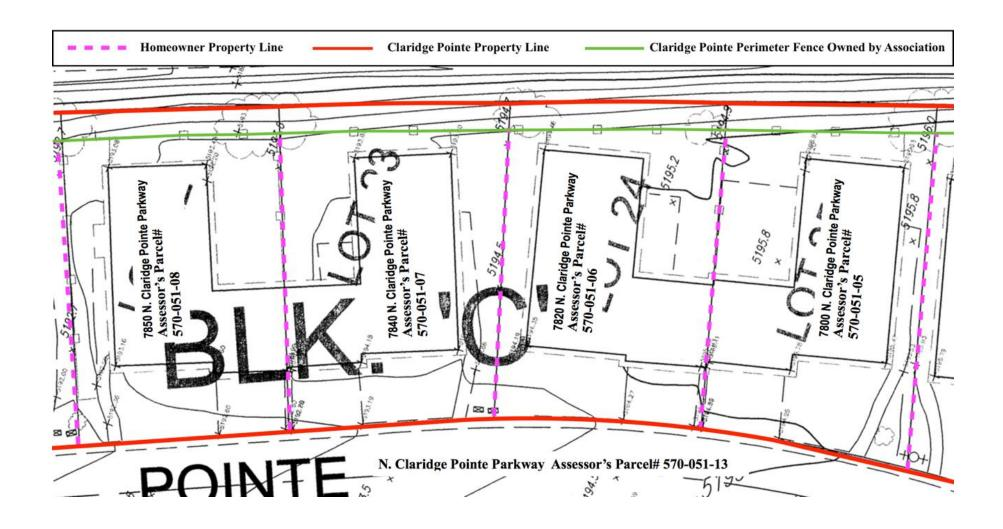


#### **Claridge Pointe Homeowners Association**

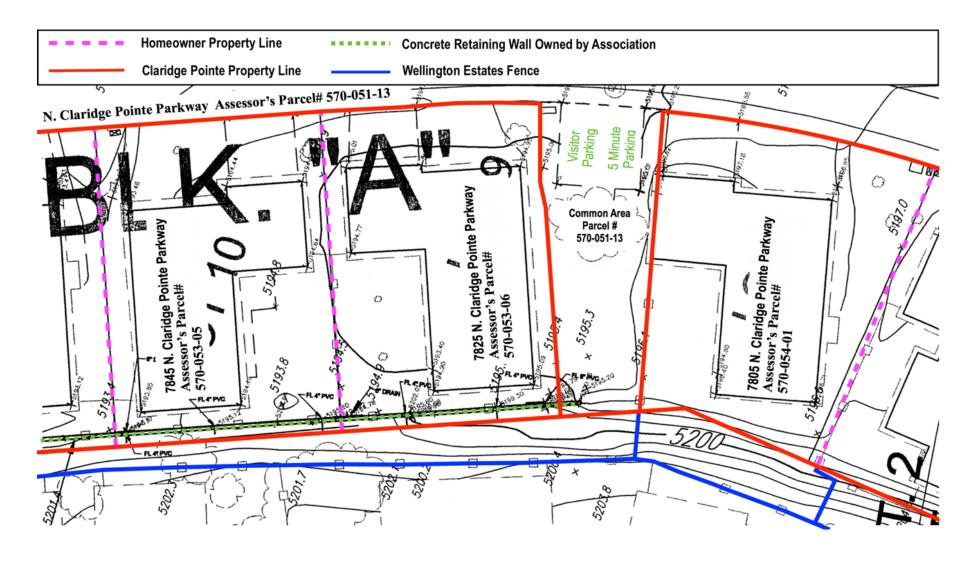
#### Part V – Topographic Maps and Plot Plans - Bigby and Associates 9/10/2003 North Claridge Pointe Parkway 7740, 7750, 7770 and 7790



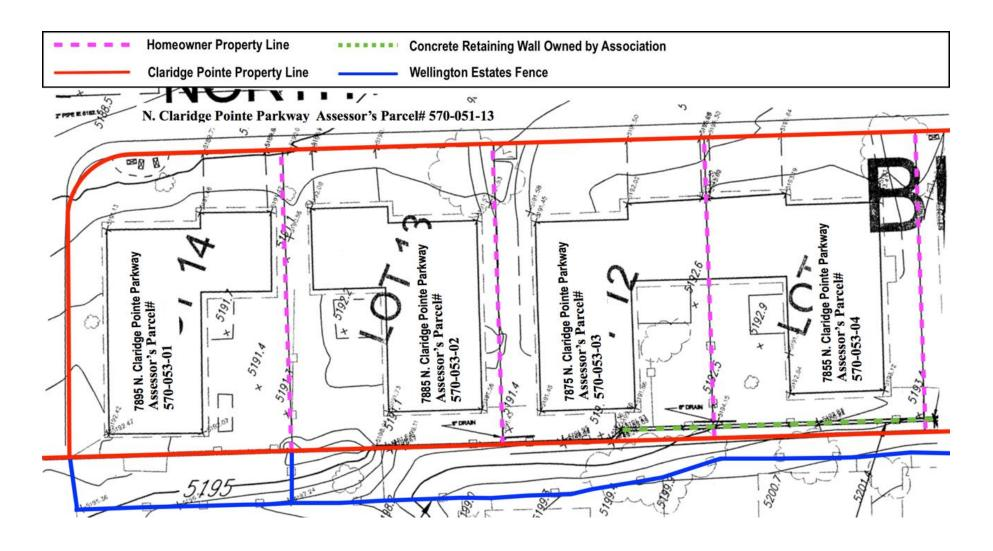
#### Claridge Pointe Homeowners Association Part V – Topographic Maps and Plot Plans - Bigby and Associates 9/10/2003 North Claridge Pointe Parkway 7800, 7820, 7840 and 7850



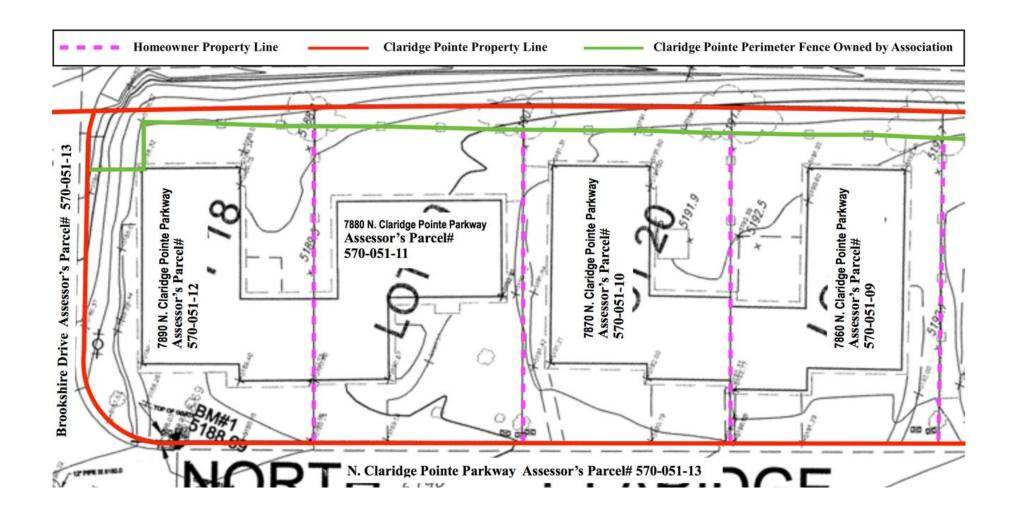
#### Claridge Pointe Homeowners Association Part V – Topographic Maps and Plot Plans - Bigby and Associates 9/10/2003 North Claridge Pointe Parkway 7805, 7825 and 7845



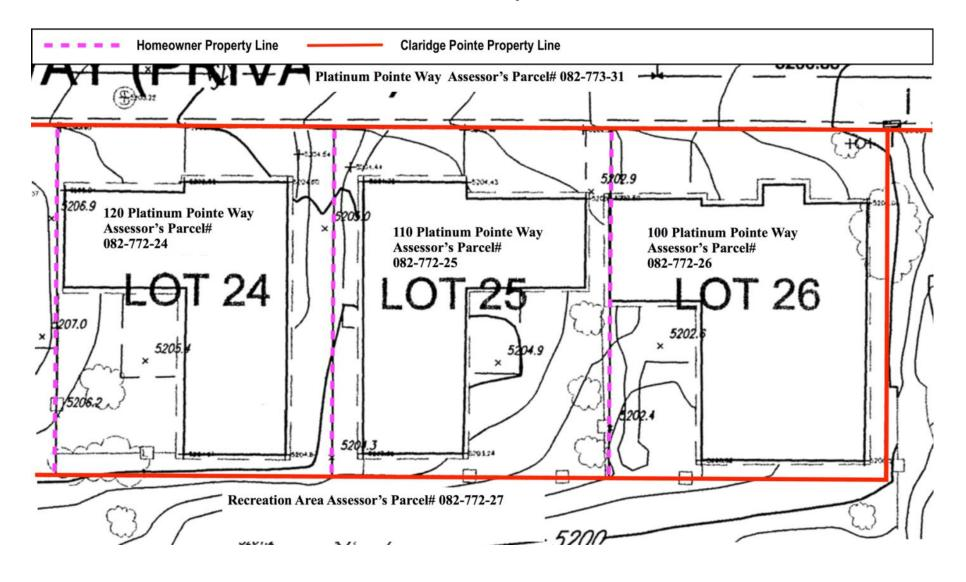
#### Claridge Pointe Homeowners Association Part V – Topographic Maps and Plot Plans - Bigby and Associates 9/10/2003 North Claridge Pointe Parkway 7855, 7875, 7885 and 7895



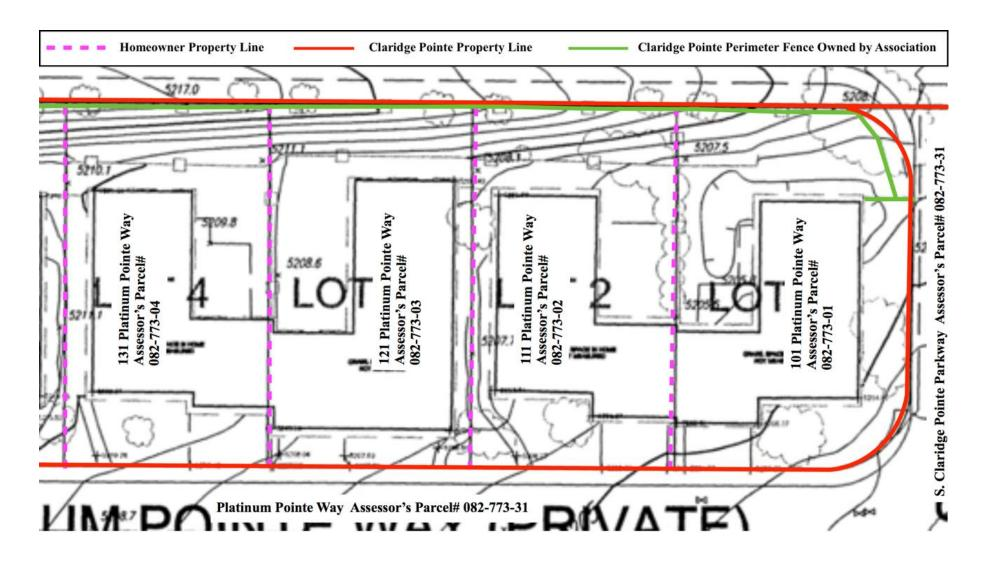
#### Claridge Pointe Homeowners Association Part V – Topographic Maps and Plot Plans - Bigby and Associates 9/10/2003 North Claridge Pointe Parkway 7860, 7870, 7880 and 7890



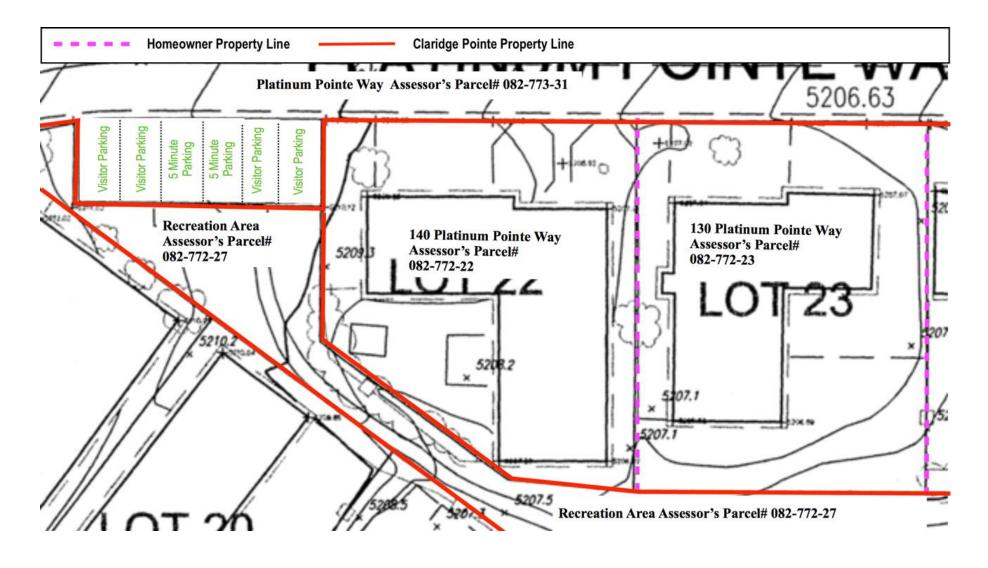
#### Claridge Pointe Homeowners Association Part V – Topographic Maps and Plot Plans - Bigby and Associates 9/10/2003 Platinum Pointe Way 100, 110, 120



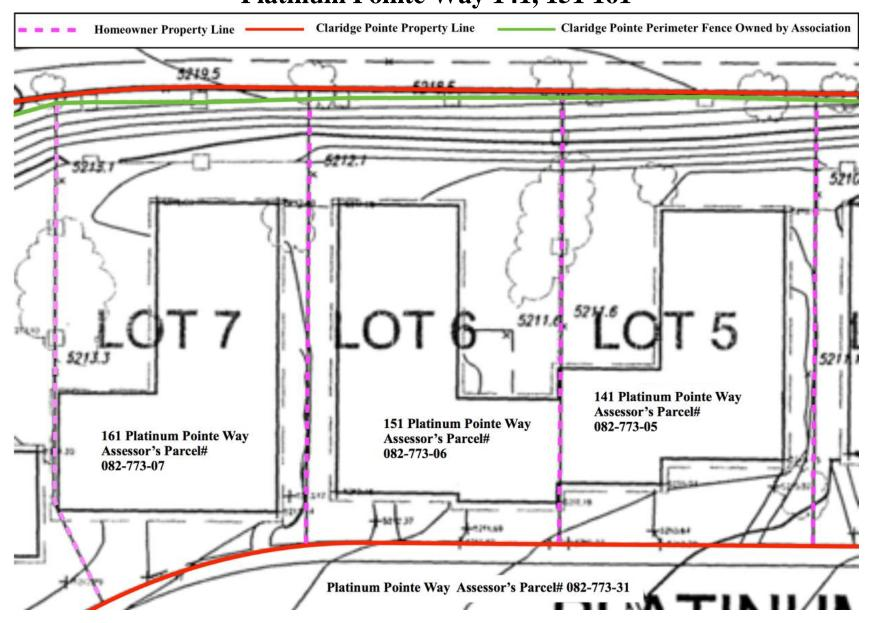
### Claridge Pointe Homeowners Association Part V – Topographic Maps and Plot Plans - Bigby and Associates 9/10/2003 Platinum Pointe Way 101, 111, 121 and 131



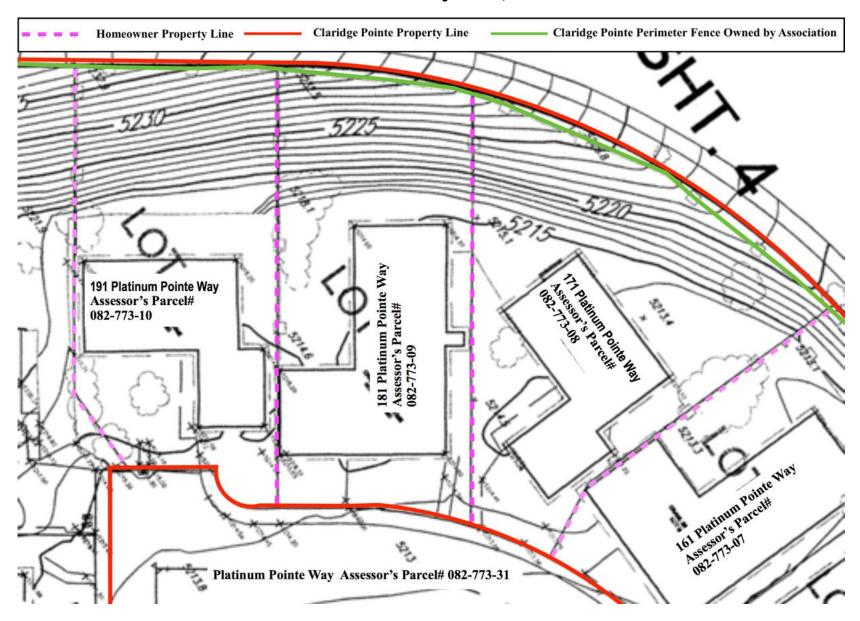
#### Claridge Pointe Homeowners Association Part V – Topographic Maps and Plot Plans - Bigby and Associates 9/10/2003 Platinum Pointe Way 130 and 140



#### Claridge Pointe Homeowners Association Part V – Topographic Maps and Plot Plans - Bigby and Associates 9/10/2003 Platinum Pointe Way 141, 151 161



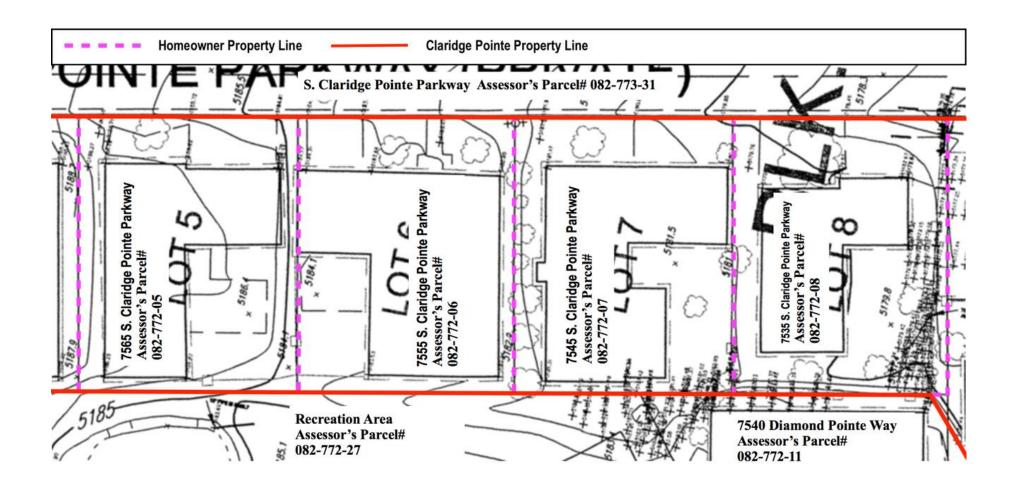
### Claridge Pointe Homeowners Association Part V – Topographic Maps and Plot Plans - Bigby and Associates 9/10/2003 Platinum Pointe Way 171, 181 and 191



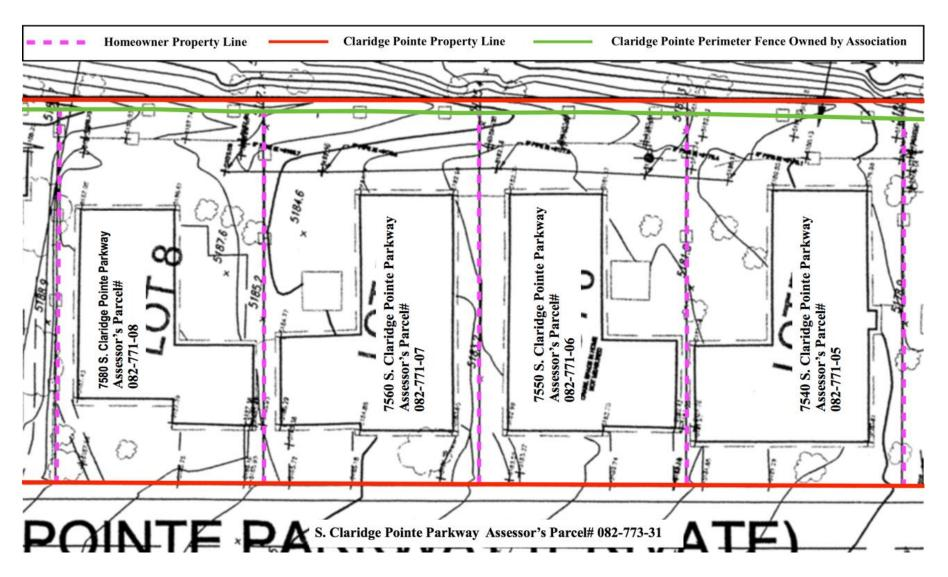
#### Claridge Pointe Homeowners Association Part V – Topographic Maps and Plot Plans - Bigby and Associates 9/10/2003 South Claridge Pointe Parkway 7500, 7510, 7520 and 7530



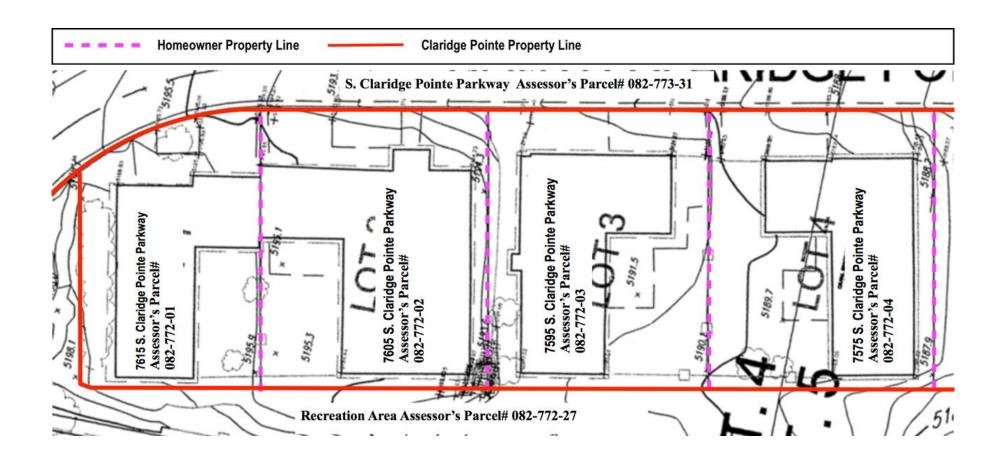
#### Claridge Pointe Homeowners Association Part V – Topographic Maps and Plot Plans - Bigby and Associates 9/10/2003 South Claridge Pointe Parkway 7535, 7545, 7555 and 7565



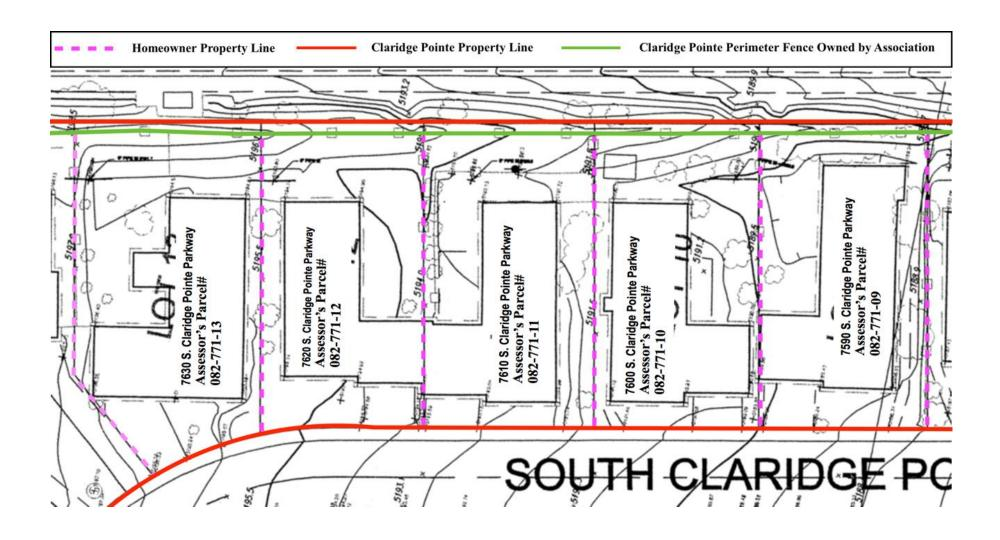
#### Claridge Pointe Homeowners Association Part V – Topographic Maps and Plot Plans - Bigby and Associates 9/10/2003 South Claridge Pointe Parkway 7540, 7550, 7560 and 7580



#### Claridge Pointe Homeowners Association Part V – Topographic Maps and Plot Plans - Bigby and Associates 9/10/2003 South Claridge Pointe Parkway 7575, 7595, 7605 and 7615



#### Claridge Pointe Homeowners Association Part V – Topographic Maps and Plot Plans - Bigby and Associates 9/10/2003 South Claridge Pointe Parkway 7590, 7600, 7610, 7620 and 7630



#### Claridge Pointe Homeowners Association Part V – Topographic Maps and Plot Plans - Bigby and Associates 9/10/2003 South Claridge Pointe Parkway 7660, 7670, 7680 and 7690

